INDEX LEGEND	RESERVED FOR RECORDER
LOCATION:	
REQUESTED BY:	
PROPRIETOR:	
SURVEYOR: ATTN: LEO BONIFAZI PLS 431 — 5TH AVE. SW CEDAR RAPIDS, IA 52404	
lbonifazi@s-b-engineering.com PH. (319) 298-8888	

#### **AREAS**

· · · · · · · · · · · · · · · · · · ·	
1/4 1/4 SECTION	AREA
SW 1/4 SW 1/4 SECTION 29	1.65 AC
SE 1/4 SW 1/4 SECTION 29	6.06 AC
NW 1/4 NW 1/4 SECTION 32	2.92 AC
NE 1/4 NW 1/4 SECTION 32	0.81 AC
TOTAL	11.44 AC

## **OWNERS**

WRIGHT BROTHERS BOULEVARD, LC 2000 PROGRESS DRIVE HIAWATHA, IA 52233 CONTACT PERSON: MR. DON PRIMUS PHONE: 319-743-7819

FAX: 319-743-7822

### **SURVEYOR**

LEO P. BONIFAZI, PLS SCHNOOR-BONIFAZI ENGINEERING & SURVEYING, LC 431 FIFTH AVENUE SW CEDAR RAPIDS IA 52404 PH (319) 298-8888

#### **LEGAL DESCRIPTION**

HUNTER COMMERCE PARK SIXTH ADDITION TO HIAWATHA, IOWA, is Parcel A, Plat of Survey No. 690, Lot 3, Fisher's Addition, a part of Parcel A, Plat of Survey No. 654, and a part of the vacated Hunter Drive right-of-way recorded in Book 5768, pages 114-115 in the Office of the Linn County Recorder, all in Hiawatha, Linn County, Iowa, described as follow:

Beginning at the Southwesterly corner of Lot 1, Hunter Commerce Park Fourth Addition to Hiawatha, Iowa; thence South 82° 12' 17" East 314.58 feet along the South line of said Lot 1 to the Southeast corner thereof;

thence North 02° 35' 21" East 329.86 feet along the East line of said Lot 1 to the Northeasterly corner thereof and a point on the Southerly right—of—way line of Ketelsen Drive and on a 330.00

thence Southeasterly along said right—of—way line through a central angle of 3° 53' 13" an arc distance of 22.39 feet (chord bearing South 88° 43' 04" East 22.38 feet);

thence North 89° 20' 24" East 276.30 feet along said right-of-way line to the beginning of a 330.00' radius curve concave Northwesterly;

thence Northeasterly along said right-of-way line through a central angle of 50° 05' 41" an arc distance of 288.53 feet (chord bearing North 64° 17' 32" East 279.43 feet); thence South 50° 45' 23" East 10.00 feet along said right-of-way line; thence North 39° 14' 37" East 204.68 feet along said right-of-way line to the Westerly right-of-way line of North Center

thence South 50° 45' 18" East 550.77 feet along said right-of-way line to the Northerly

right-of-way line of Mitchell Drive;

thence South 65° 24' 07" West 278.73 feet along said Northerly right-of-way line; thence South 71° 24' 07" West 397.77 feet along said Northerlyright-of-way line; thence South 82° 24' 07" West 223.94 feet along said Northerly right—of—way line; thence South 00° 51' 20" East 60.42 feet along said right-of-way line;

thence North 82° 24' 07" East 110.01 feet along the Southerly right-of-way line of said Mitchell Drive to the Northeast Corner of Parcel A, Plat of Survey No. 690 and a point on a 60.00' radius curve concave Northwesterly;

thence Southwesterly along the east line of said Parcel A through a central angle of 48° 22' 28" an arc distance of 50.66 feet (chord bearing South 39° 57' 56" West 49.17 feet);

thence South 25° 50' 53" East 11.60 feet along the East line of said Parcel A;

thence South 35° 59' 27" West 61.71 feet along the East line of said Parcel A thence South 06° 24' 58" East 155.46 feet along the East line of said Parcel A;

thence South 35° 58' 56" West 100.18 feet along the East line of said Parcel A to the South corner thereof and a point on the Interstate 380 right-of-way line;

thence North 53° 53' 35" West 476.79 feet along said right-of-way line;

beginning, containing 11.44 acres, subject to covenants, easements and restrictions of record. For the purpose of this description, the South line of Lot 1, Hunter Commerce Park Fourth

thence North 53° 09' 10" West 260.96 feet along said right-of-way line to the point of

Addition is assumed to bear South 82° 12' 17" East.

Hunter Commerce Park First Addition to Hiawatha, Iowa

September 8, 1999 in the Office of the Linn County

Hunter Commerce Park Second Addition to Hiawatha,

lowa was recorded in Book 5721, Pages 649-664 on

July 19, 2004 in the Office of the Linn County Recorder.

Hunter Commerce Park Third Addition to Hiawatha, Iowa

was recorded in Book 8027, Pages 94—109 on August

22, 2011 in the Office of the Linn County Recorder.

was recorded in Book 3970, Pages 90-100 on

Recorder.

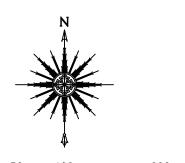
# ---- ADJOINING LOT LINE

—— — — SECTION LINE ---- EASEMENT LINE ---- EASEMENT LINE ON ADJOINING LOT FOUND 1/2" REBAR W/YELLOW CAP

**LEGEND** 

NO. 11809 (UNLESS OTHERWISE FOUND "X" CUT INTO CONCRETE

PAVEMENT SET 5/8" IRON REBAR W/ORANGE CAP NO. 13480 RECORDED MEASURMENT



# FINAL PLAT

**HUNTER COMMERCE PARK** SIXTH ADDITION TO HIAWATHA, IOWA

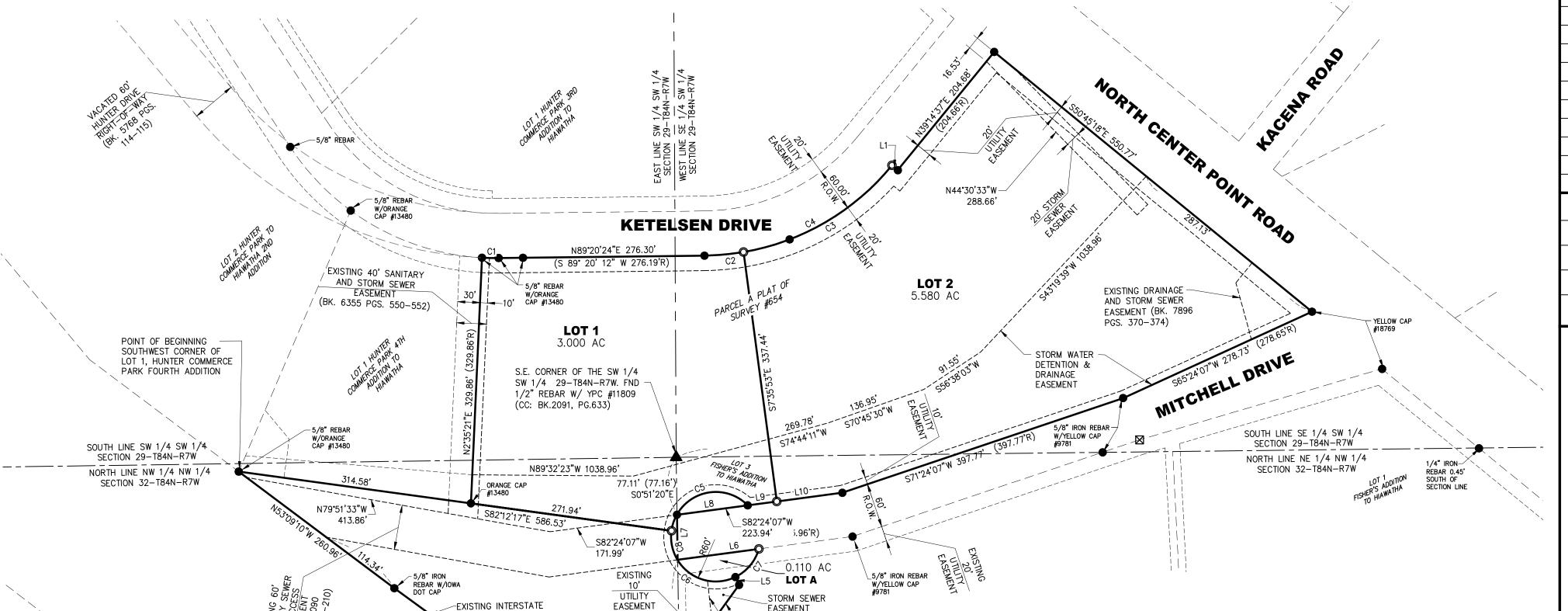
SCALE IN FEET **DATE OF SURVEY** 

LOT 3

2.754 AC

5/8" IRON ---REBAR W/IOWA DOT CAP

CINE NW 1/4 NW 1/4 CION 32—T84N—R7W LINE NE 1/4 NW 1/4 CION 32—T84N—R7W



EASEMENT

\_N6°24'58"W

13480

SIGNATURE: EO P. BONIFAZI

CENSE NO. 13480

## NOTES Hunter Commerce Park Sixth Addition to Hiawatha, Iowa is constrained within the NAD 83- lowa North reference frame which accounts for the variance in bearings of Hunter Commerce Park Fourth Addition to Hiawatha, lowa was recorded in Book 8670, Pages 146-160 on All public utility easements are now being dedicated to May 10, 2013 in the Office of the Linn County

the public as shown on the final plat. Hunter Commerce Park Fifth Addition to Hiawatha, Lot A is now being dedicated to the City of Hiawatha lowa was recorded in Book 10676, Pages 63-72 on for public road right—of—way to be known as Mitchell JUNE 11, 2020 in the Office of the Linn County

> Fisher's Addition to Hiawatha, lowa was recorded in Book 3279, Pages 369-377 on January 12, 1996 in the Office of the Linn County Recorder.

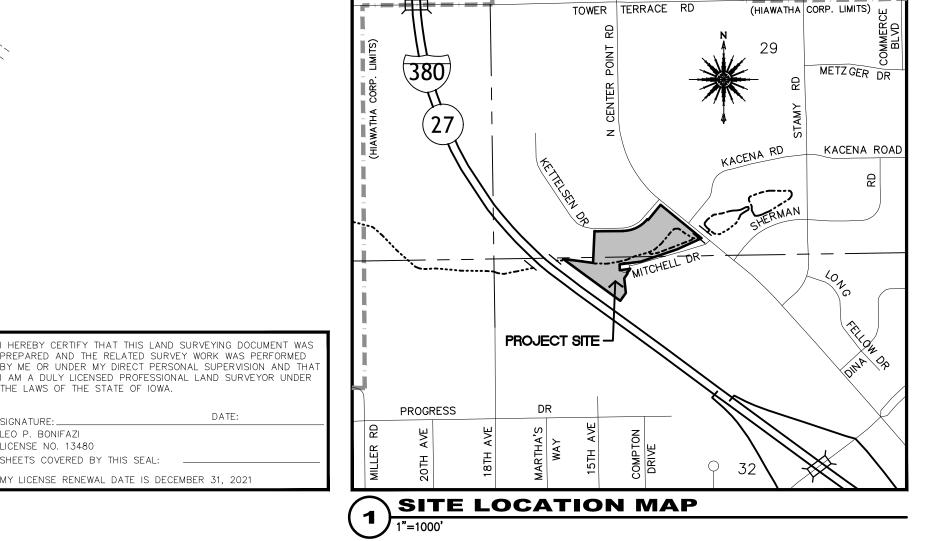
Plat of Survey No. 654 was recorded in Book 3840, Page 278 on February 3, 1999 in the Office of the Linn County Recorder.

Plat of Survey No. 690 was recorded in Book 3965, Page 328 on August 31, 1999 in the Office of the

LINE	LENGTH BEARING	
L1	10.00'	S 50°45'23" E
L2	100.18'	S 35*58'56" W
L3	155.46'	S 06°24'58" E
L4	61.71'	S 35°59'27" W
L5	11.60'	S 25°50'53" E
L6	110.01'	S 82°24'07" W
L7	60.42'	N 00°51'20" W
L8	95.69'	N 82°24'07" E
L9	39.49'	S 82°24'07" W
L10	88.75'	S 82°24'07" W

LINE TABLE

CURVE TABLE						
CURVE	LENGTH	RADIUS	DELTA	CHORD BEARING	CHORD	
C1	22.39'	330.00'	3°53'13"	S 88°43'04" E	22.38'	
C2	52.79'	330.10'	9*09'48"	N 84°45'28" E	52.74	
C3	235.74'	330.01'	40*55'40"	N 59°42'32" E	230.76	
C4	288.53'	330.00'	50°05'41"	N 64°17'32" E	279.43	
C5	133.67'	60.00'	127°38'51"	S 71°28'35" W	107.69'	
C6	129.33'	60.00'	123°30'01"	S 54°05'50" E	105.71	
C7	50.66'	60.00'	48°22'28"	N 39°57'56" E	49.17'	
C8	129.33'	60.00'	123°30'01"	S 54°05'50" E	105.71	



Engineering & Surveying

SCHNOOR-BONIFAZI ENGINEERING & SURVEYING, LC 431 FIFTH AVENUE SW CEDAR RAPIDS, IA 52404 (319) 298-8888 (PHONE)

REVISIONS

DRAWN: LEO BONIFAZI

APPROVED: LEO BONIFAZI SCALE: 1"=100' DATE: 2/4/2021

PROJECT NO.: 21010

0 0 ADDI

(HIAWATHA CORP. LIMITS)

**FINAL PLAT HUNTER COMMERCE** PARK SIXTH **ADDITION** 

HIAWATHA, IOWA

1-0F-1